

Multi-Station for MWD: Update and Validation

Brett van Steenwyk

Algorithms and Analytical Thinking



"Unstart": Heuristic, then Simplex Optimizer 2

Stage

Outliers:

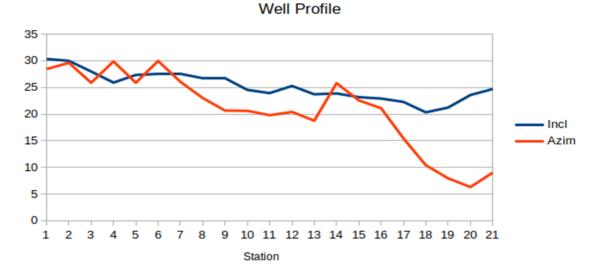
X reading at 14 station affects mostly B_{boriz}

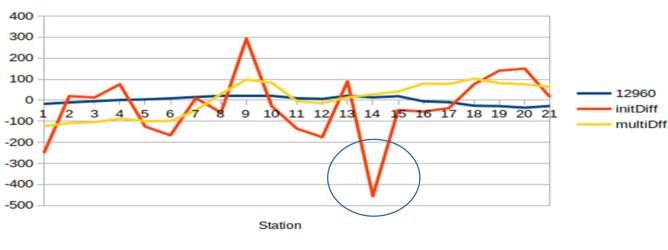
RMS Azim

Error:

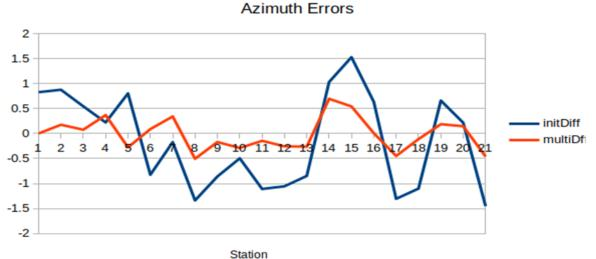
0.91° to

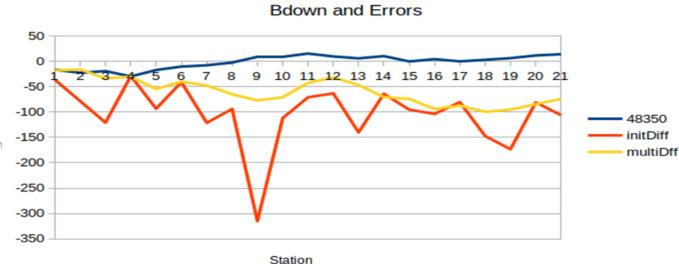
 0.33°





Horizontal B and Errors

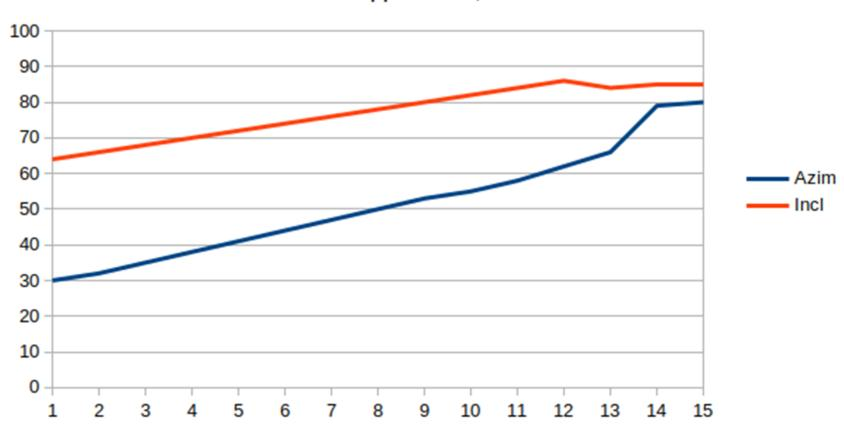






Profile from Appendix B, SPE #125677

Profile data is synthetic



We still need to show enough performance to make running this worthwhile.

Avoiding Bad Runs: Do Nothing! (when appropriate)





Error Model Basis for setting parameters in multi-station

Parameters also used to Generate synthetic data
For testing

Accelerometer Bias	0.5mg
Accelerometer Scale	0.0004
Accelerometer Misalignment	0.2°
Gravity Reference	0.3mg
Accelerometer Reading Unc	0.2mg
Magnetometer Bias X-hole	80nT
Magnetometer Bias Down	450nT
Magnetometer Scale	0.0016
Magnetometer Misalignment	0.2°
Earth Field Reference	65nT
Dip Reference	0.12°
Magnetometer Reading Unc	40nT



Additional parameters for performance and reliability testing

Nominal Total Field	50000nT
Nominal Dip	75°
# Trials	2000
# stations	18
Outlier Confidence Value	98.5%
Intended X-Hole Abias Improvement	
Intended D-Hole Abias Improvement	
Intended X-Hole Mbias Improvement	
Intended D-Hole Mbias Improvement	
Highside Toolface	random
Initial Azimuth	random



Process	Azim	Incl	HTF	Gtotal (mg)		Bdown (nT)	Pos X	Pos Y	Pos Z
Unbiased	1.20°	0.033°	0.053°	0.67	264.7	314.6	24.4'	13.6'	0.51'
SS	0.71°	0.033°	0.053°	0.59	93.2	73.0	11.1'	4.7'	0.51'
MS	0.50°	0.030°	0.038°	0.35	70.6	64.8	10.6'	4.2'	0.47'

Outliers: Accelerometer: 5 instances of single outlier in run

Magnetometer: 97 instances of single outlier in run

3 instances of pair of outliers in run

	# Worse	Avg of Worse
Azimuth	352/2000	0.84°
Inclination	735/2000	0.032°
Highside TF	377/2000	0.027°

A worse inclination appears to remain well-behaved: details in the chart to the left

Count	% Increase	Net Incl RMS
493	0-50	0.032°
127	50-100	0.031°
56	100-150	0.035°
20	150-200	0.031°
12	200-250	0.034°
14	250-300	0.035°
13	300+	0.033°



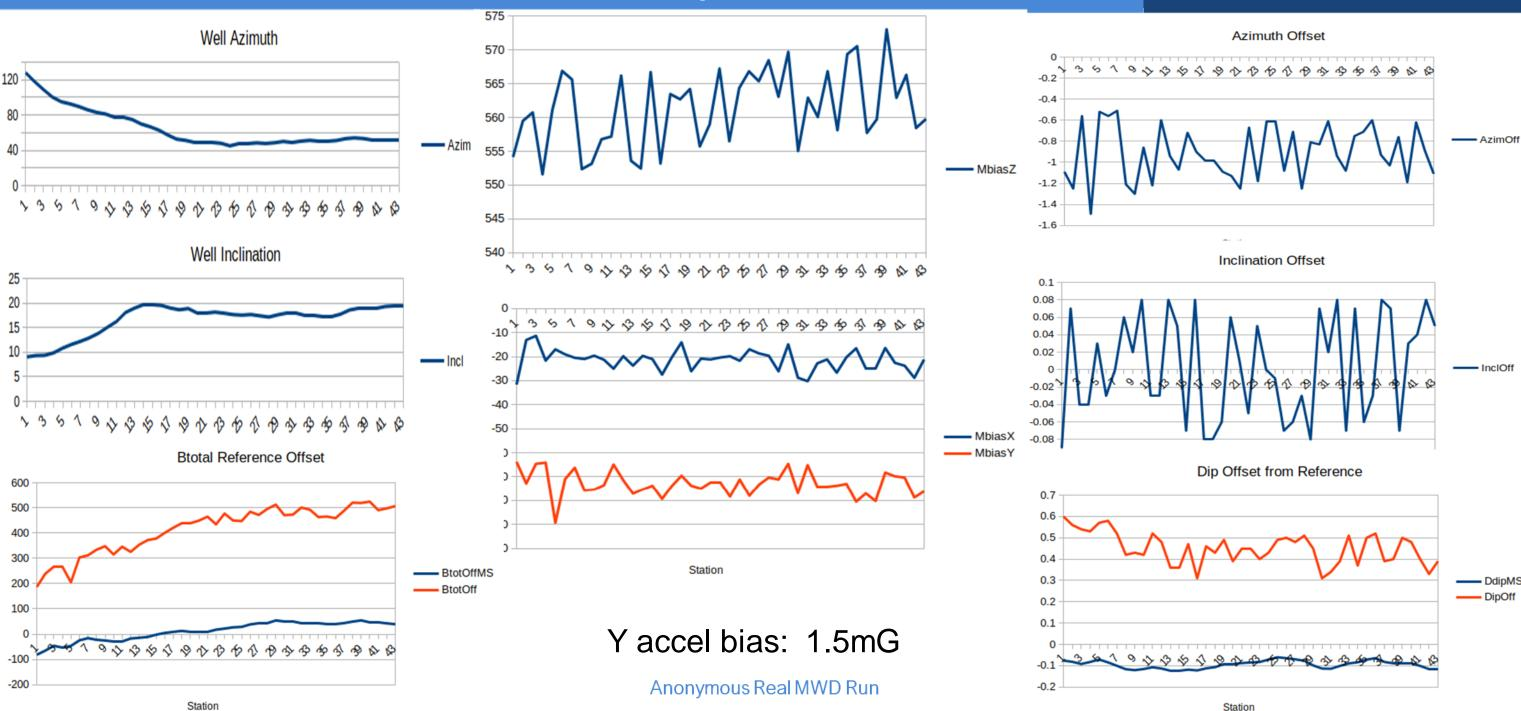


Azimuth distribution has a long tail

Count	% increase	Azimuth RMS
228	50	0.52
78	100	0.81
45	150	0.72
16	200	0.99
15	250	1.32
6	300	1.21
36	350+	1.36



Wellbore Positioning Technical Section





Coming soon: Merging Multistation and Passive Ranging:

"Multistation with a Pole Dance"

- 1.Is there a pole out there (confidence level)?
- 2.Is there more than one pole out there?